



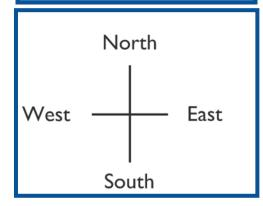


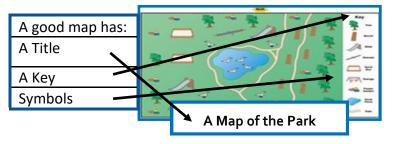
Why we Love Wrotham

What makes Wrotham unique?



Compass points





By the end of this unit we will be able to:

Identifying key features of a map.


Understand what a map is and why we use them.

Identify human and physical features within our local area.

Understand what an aerial view is.

Draw an aerial map of our school.

Plan a route using a map.



Key Vocabulary	
Symbol	Pictures on a map to represent different human or physical
	features.
Town	An urban area with a fixed boundary that is smaller than a
	city
Village	A community made up of a small number of houses, usually
	in a country area.
Church	A religious place of worship
School	A place of learning
Road	A surface for vehicles to travel from one place to another
Pathways	Safe places to walk